

Using CARE Online

Welcome to the Safety Portal

Jesse Norris



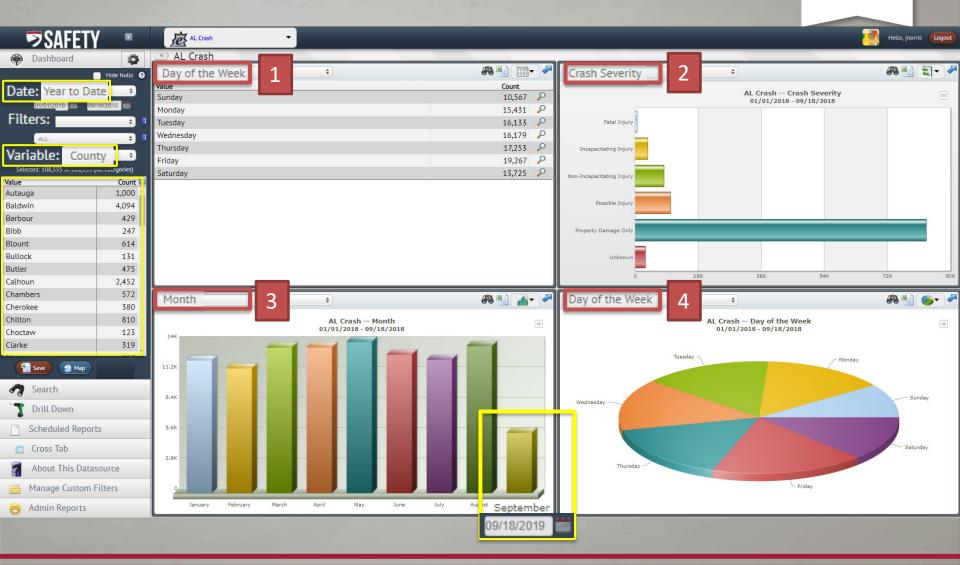
SAFETY PORTAL



- Safety Dashboard
 - Quick look at current trends
 - See what was has been reported
 - Yesterday
 - This month
 - Year-to-date

SAFETY PORTAL DASHBOARD





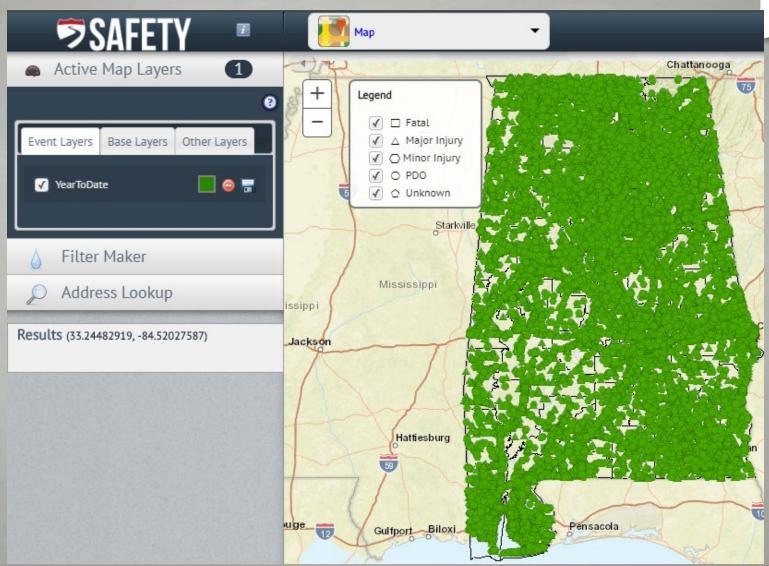
SAFETY PORTAL



- Safety Map
 - Look at mappable crashes
 - Mileposted routes and Intersections provide best location accuracy
 - Only 85% can be mapped
 - Mileposted and Intersections is much higher
 - Great way at getting birds-eye view
 - Use Map Tools to "clear up" and see more crash details.

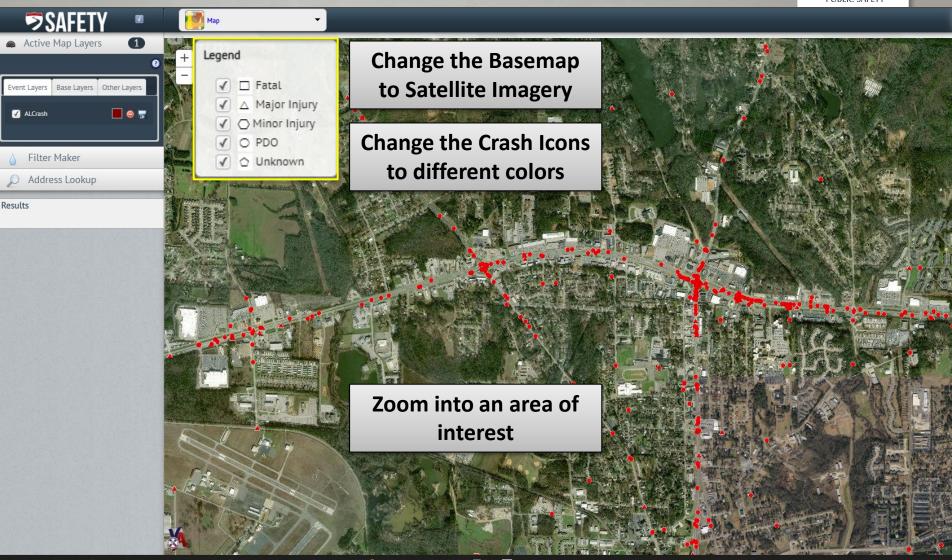
SAFETY PORTAL MAP





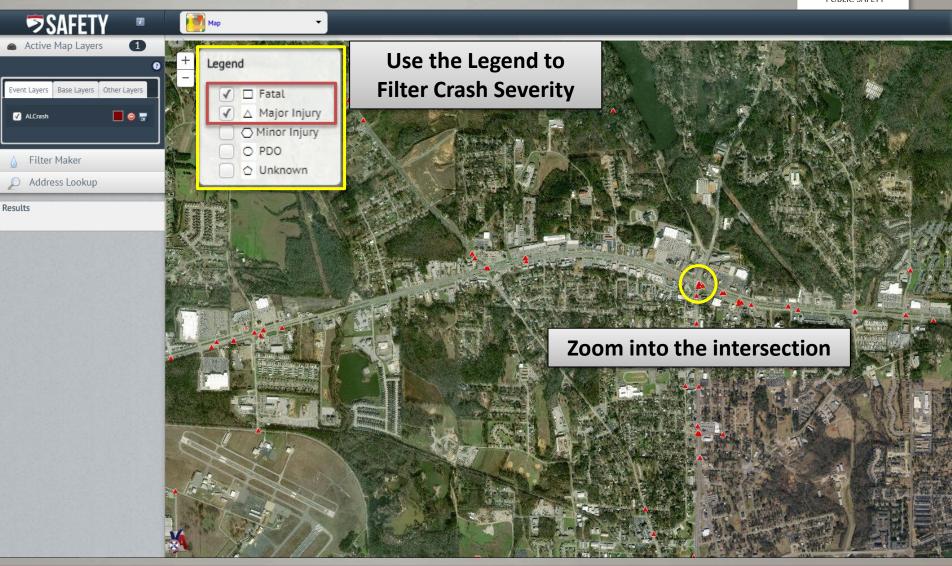
SAFETY PORTAL MAP





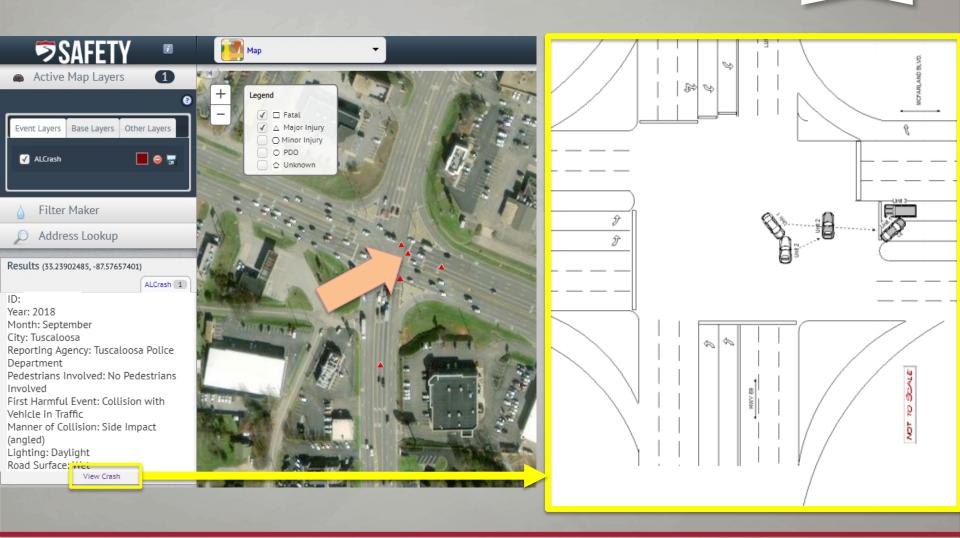
SAFETY PORTAL MAPPING





SAFETY PORTAL CRASH DIAGRAM RETRIEVAL





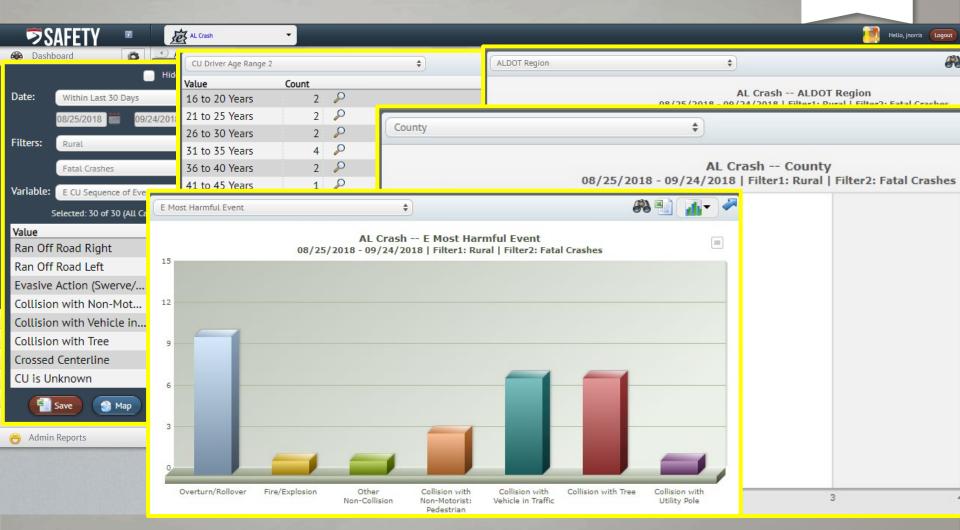
MAP – QUICK LOOK





SAFETY PORTAL DATA





DATA PROTECTION, RETENTION, AND INTEGRITY – DATA PRIVACY



- ALDOT's Crash Data Non-disclosure Policy
 - Study and research purposes only
 - Only within agency
 - Outside agency (i.e. Contractors) transfer of data require recipient comply with ALDOT's Non-disclosure Policy
 - Specific location data is protected and not for public consumption

Waymon Benifield

ALDOT Safety Administrator 334-242-6705

benifieldw@dot.state.al.us

Contact Waymon if there is a question about adhering to this policy or receiving login access.


CONFIDENTIAL INFORMATION - This document is based on information compiled or collected pursuant to 23 U.S.C. §§130 and 148 and other federal safety programs and is exempt from discovery or admission under 23 U.S.C. §§402 and 409.

SAFETY PORTAL CONTACTS



Jesse Norris
Safety User Trainer
Center for Advanced Public Safety (CAPS)
jesse.norris@ua.edu

- Instruction and assistance
- Tips and suggested best practices
- Tech feedback Keep improving our tools



THANK YOU

Any questions or comments?

Jesse Norris Senior Research Analyst

Center for Advanced Public Safety Tuscaloosa, AL | (866) 349-2273 caps.ua.edu

Connect with UACAPS f

